303.64 ACRES McCOOK COUNTY LAND

RIDAY, AUGUST 5TH AT 10:00AM

MARY
THE LUCE BER
TRUST

"We Sell The Earth And Everything On It!" 800.251.3111 | Marion, SD | WiemanAuction.com Wieman Land & Auction Inc., 44628 SD HWY 44, Marion SD 57043



303.64 ACRES CANISTOTA TOWNSHIP MCCOOK COUNTY LAND AUCTION

Due to the passing of our mother, we will offer the following farm land at auction at the Wieman Auction Facility located from Marion SD, 1 mile south and ½ mile west on

FRIDAY, AUGUST 5TH 10:00 AM

Land will be offered in 3 tracts: 143.64 Acres, 160 Acres or 303.64 Acres

TRACT # 1 - 143.64 ACRES

This tract is located from Canistota SD, NW Corner, 2 ½ Miles West and 1 ½ Miles North

It consists of 143.64 acres of unimproved farmland. The FSA Office reports that it currently has 136.64 acres tillable and the balance in pasture and road right-of-way. The predominate soil types are Clarno Loam, Clarno-Ethan-Bonilla Loams, Clarno-Bonilla Loams, Ethan-Betts Loams, Tetonka Silty Loam and Crossplain Clay Loam and it has as 76.4 soil productivity rating. This tract farms well due to ditching and tilling that has been done. The annual real estate taxes are \$3117.36. We invite you to view this tract at your convenience. This tract would make an excellent add unit for farmer or investor.

LEGAL: The NE ¼ except Theel-Weber Addition in Section 19-102-54, McCook County, South Dakota

TRACT # 2 – 160 ACRES UNIMPROVED

This tract attaches to the south end of Tract # 1

This tract consists of 160 acres of unimproved farmland. The FSA Office indicates that it has 102 acres tillable and the balance in pasture and road right-of-way. The pasture is level to rolling with good grass, and has a dugout stock dam that needs assistance in dry years. The predominate soil types are Clarno Loam, Clarno-Bonilla Loams, Ethan-Betts Loams, Betts-Ethan Loams, Clarno-Ethan-Bonilla Loams, Worthing Silty Clay Loam and Crossplain Clay Loam and the tillable acres has a 80.8 soil productivity rating and the pasture has a 54.5 productivity rating. The annual real estate taxes are \$3326.62.

LEGAL: The SE ¼ of Section 19-102-54, McCook County, South Dakota

TRACT # 3 - 303.64 ACRES

This is a combination of Tracts 1 & 2.

This is an excellent opportunity for farmer or investor to acquire productive farmland in a desirable location!

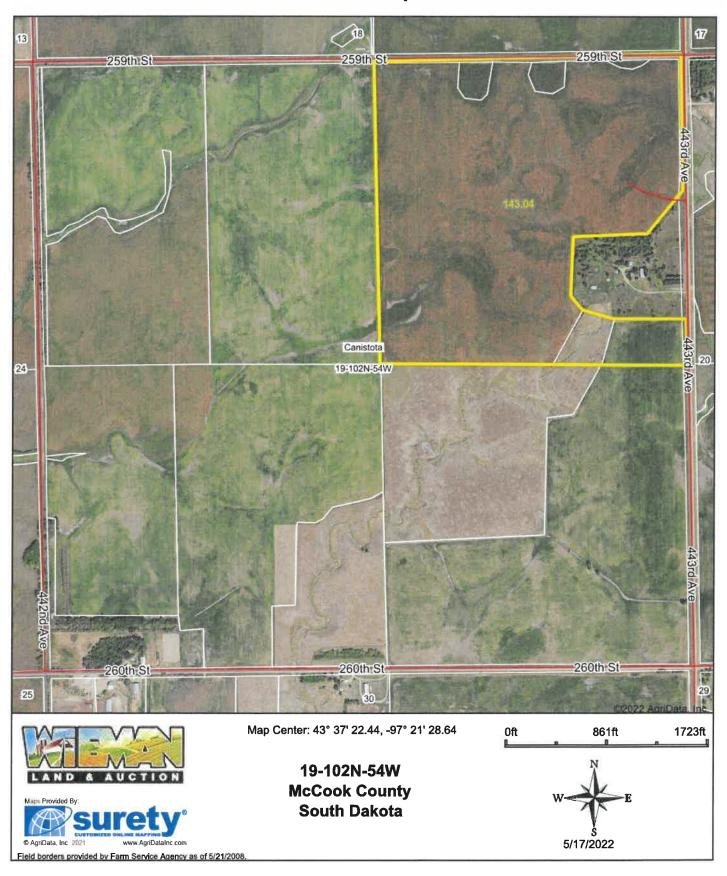
TERMS: Cash sale with 10% nonrefundable downpayment the day of the sale and the balance on or before October 7, 2022. The new buyer will receive landlord's possession on the closing date and full possession for the 2023 crop year January 1, 2023, with possible fall tillage rights after the 2022 crop is harvested. The sellers are retaining all rents for the 2022 crop year. The sellers will pay all of the 2022 RE Taxes. The buyer will receive a Trustee's Deed for the properties and the cost of title insurance will be split 50/50 between the buyer and the seller. Sold subject to confirmation by the trustee. Wieman Land & Auction Co. is representing the sellers in this transaction. No Buyer Broker representation is offered in this transaction. For Buyer Info Packet, visit our website at www.wiemanauction.com or call 800-251-3111 and we will send one to you.

MARY THEEL WEBER TRUST DAWN KRUMVIEDA TRUSTEE

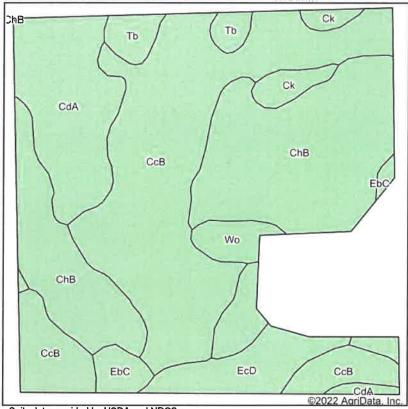
Wieman Land & Auction Co., Inc.
Rich, Kevin, Mike, Ryan & Derek Wieman
& Nathan Timmermans, RE Brokers
Marion SD 800-251-3111

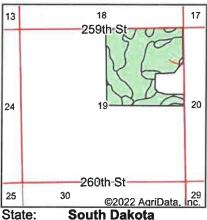
Roger Gerlach Attorney At Law Salem SD 605-425-2911

Aerial Map



Soils Map





South Dakota County: **McCook** Location: 19-102N-54W Township: Canistota Acres: 143.04

Date: 5/17/2022







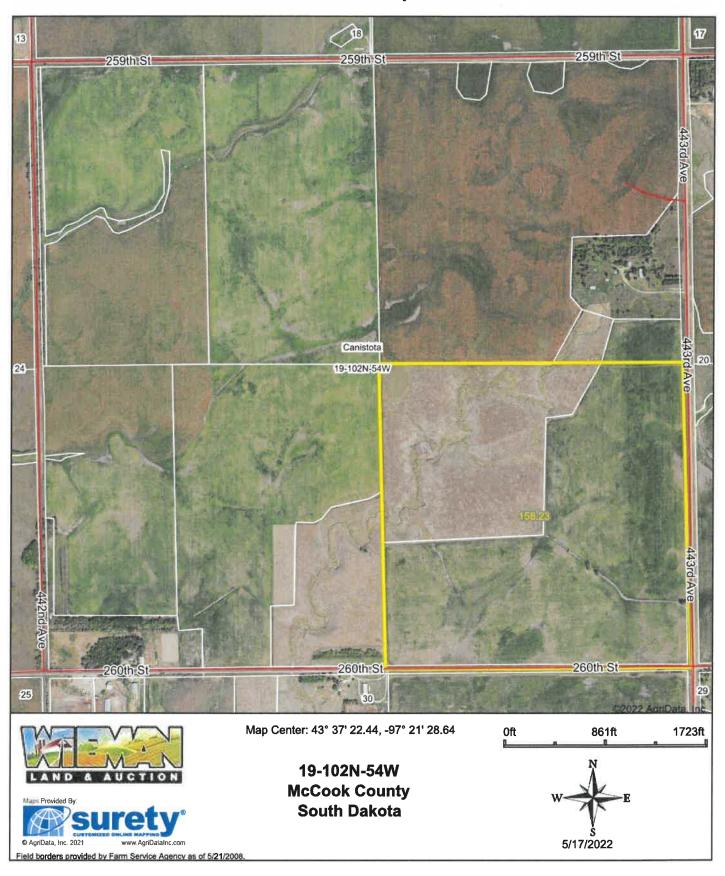
Soils data provided by USDA and NRCS.

00110 0	ata provided by GOD/t and titled:			·	3
Area	Symbol: SD087, Soil Area Version: 23				
Code	Soil Description	Acres	Percent of field	Non-Irr Class *c	Productivity Index
СсВ	Clarno loam, 2 to 6 percent slopes	55.90	39.1%	lle	82
ChB	Clamo-Ethan-Bonilla loams, 1 to 6 percent slopes	46.76	32.7%	lle	78
CdA	Clarno-Bonilla loams, 0 to 2 percent slopes	18.53	13.0%	llc	88
EcD	Ethan-Betts loams, 9 to 15 percent slopes	7.71	5.4%	Vie	30
Tb	Tetonka silt loam, 0 to 1 percent slopes	3.91	2.7%	IVw	56
EbC	Clarno-Ethan-Bonilla loams, 2 to 9 percent slopes	3.84	2.7%	Ille	69
Ck	Crossplain clay loam	3.34	2.3%	llw	77
Wo	Worthing silty clay loam, 0 to 1 percent slopes	3.05	2.1%	Vw	30
	•		Neighted Average	2,36	76.4

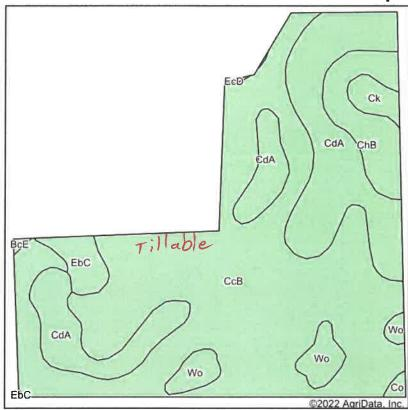
^{*}c: Using Capabilities Class Dominant Condition Aggregation Method

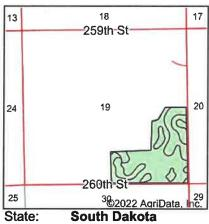
Soils data provided by USDA and NRCS.

Aerial Map



Soils Map





State: South Dakota
County: McCook
Location: 19-102N-54W
Township: Canistota

Acres: **102.28**Date: **6/15/2022**







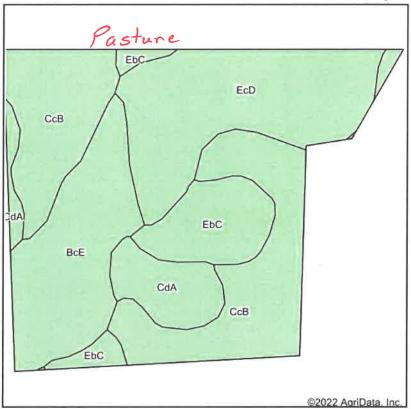
Soils	data	provi	ided b	y US	DA ar	nd NF	≀CS.

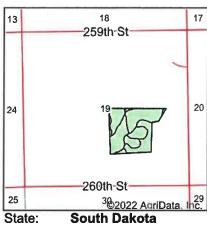
Area	Symbol: SD087, Soil Area Version: 23				
Code	Soil Description	Acres	Percent of field	Non-Irr Class *c	Productivity Index
CcB	Clamo loam, 2 to 6 percent slopes	60.39	59.0%	lle	82
CdA	Clamo-Bonilla loams, 0 to 2 percent slopes	26.65	26.1%	llc	88
ChB	Clamo-Ethan-Bonilla loams, 1 to 6 percent slopes	6.52	6.4%	lle	78
Wo	Worthing silty clay loam, 0 to 1 percent slopes	3.98	3.9%	Vw	30
EbC	Clamo-Ethan-Bonilla loams, 2 to 9 percent slopes	2.43	2.4%	Ille	69
Ck	Crossplain clay loam	1.70	1.7%	llw	77
Со	Clamo-Crossplain complex, 0 to 2 percent slopes	0.38	0.4%	lic	82
BcE	Betts-Ethan loams, 15 to 40 percent slopes	0.15	0.1%	VIIe	18
EcD	Ethan-Betts loams, 9 to 15 percent slopes	0.08	0.1%	Vle	30
	***	1	Neighted Average	2.15	80.8

^{*}c: Using Capabilities Class Dominant Condition Aggregation Method

Soils data provided by USDA and NRCS.

Soils Map





State: South Dakota
County: McCook
Location: 19-102N-54W
Township: Canistota

Acres: **52.29**Date: **6/15/2022**







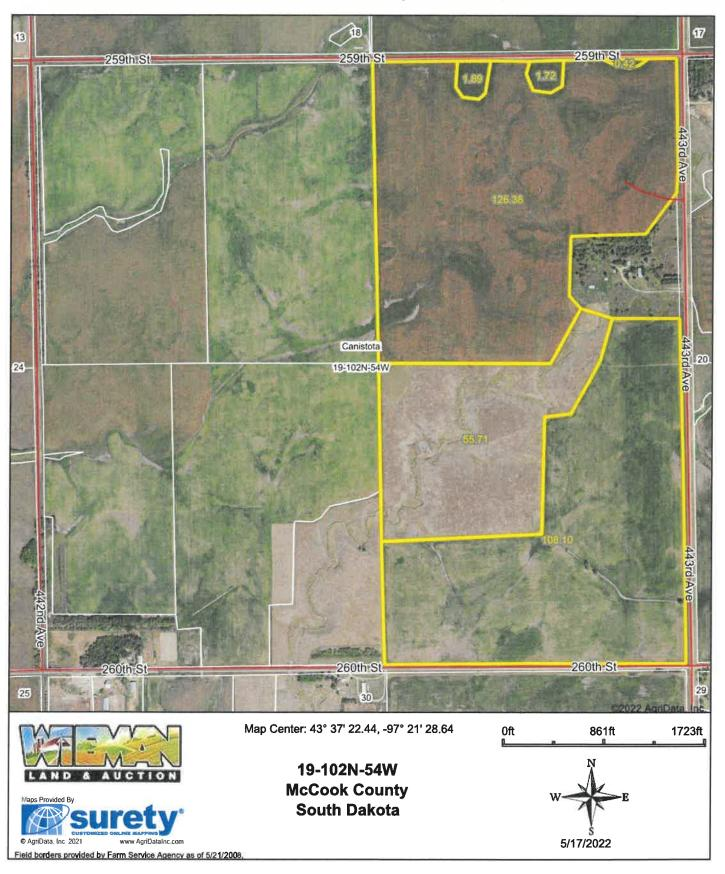
Soils data provided by USDA and NRCS.

	provided by deby tallet like to				
Area	Symbol: SD087, Soil Area Version: 23				
Code	Soil Description	Acres	Percent of field	Non-Irr Class *c	Productivity Index
CcB	Clarno loam, 2 to 6 percent slopes	17.75	33.9%	lle	82
EcD	Ethan-Betts loams, 9 to 15 percent slopes	13.78	26.4%	Vle	30
BcE	Betts-Ethan loams, 15 to 40 percent slopes	10.51	20.1%	VIIe	18
EbC	Clamo-Ethan-Bonilla loams, 2 to 9 percent slopes	5.90	11.3%	llle	69
CdA	Clarno-Bonilla loams, 0 to 2 percent slopes	4.35	8.3%	llc	88
		1	Weighted Average	4.17	54.5

^{*}c: Using Capabilities Class Dominant Condition Aggregation Method

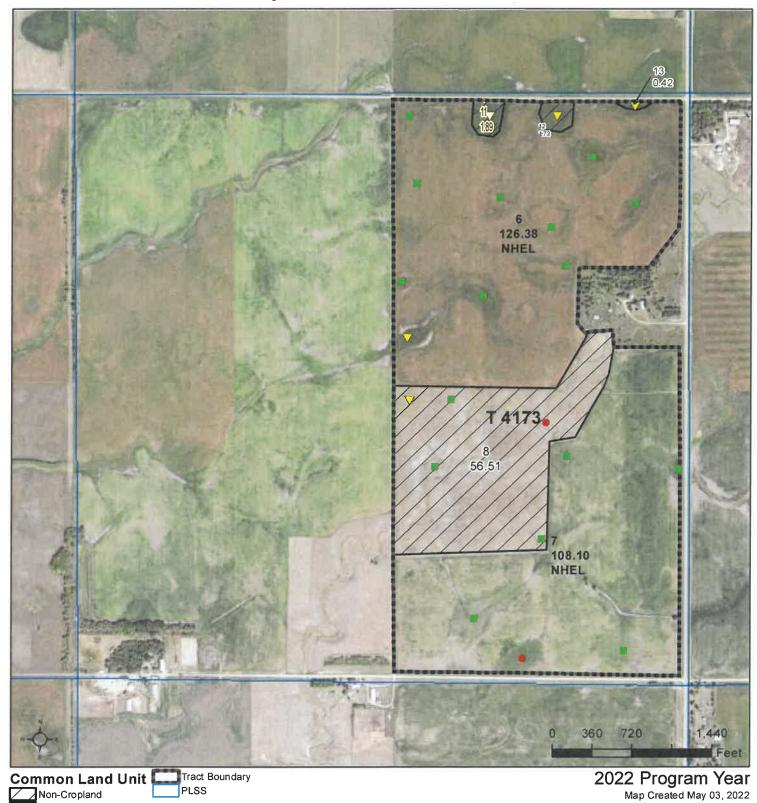
Soils data provided by USDA and NRCS.

Aerial Map





McCook County, South Dakota



Wetland Determination Identifiers

Restricted Use

Cropland

▼ Limited Restrictions

Exempt from Conservation Compliance Provisions

Farm **5803**

19-102N-54W-McCook

United States Department of Agriculture (USDA) Farm Service Agency (FSA) maps are for FSA Program administration only. This map does not represent a legal survey or reflect actual ownership; rather it depicts the information provided directly from the producer and/or National Agricultural Imagery Program (NAIP) imagery. The producer accepts the data 'as is' and assumes all risks associated with its use. USDA-FSA assumes no responsibility for actual or consequential damage incurred as a result of any user's reliance on this data outside FSA Programs. Wetland identifiers do not represent the size, shape, or specific determination of the area. Refer to your original determination (CPA-026 and attached maps) for exact boundaries and determinations or contact USDA Natural Resources Conservation Service (NRCS).

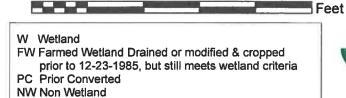
Certified Wetland Determination

Field Office: Salem FO Certified by: D Hobbick Legal Desc. E2 19-102-54

Agency: USDA-NRCS Date: 11/2/16 Tract: 4173







See NRCS CPA-026E for definitions and additional info.

1,000

1,500

2,000

500

500 250 0





SOUTH DAKOTA MCCOOK

Form: FSA-156EZ

United States Department of Agriculture Farm Service Agency

FARM: 5803

11:03 AM

Prepared: 6/8/22

Crop Year: 2022

Abbreviated 156 Farm Record

CRP Contract Number(s) : None Recon ID : None **Transferred From** None ARCPLC G/I/F Eligibility Eligible

See Page 2 for non-discriminatory Statements.

	Farm Land Data								
Farmland	Cropland	DCP Cropland	WBP	WRP	CRP	GRP	Sugarcane	Farm Status	Number Of Tracts
295.02	234.48	234.48	0.00	0.00	0.00	0.00	0.00	Active	1
State Conservation	Other Conservation	Effective DCP Cropland	Double (Cropped	MPL	Acre Election	EWP	DCP Ag.Rel. Activity	Broken From Native Sod
0.00	0.00	234.48	0.0	00	0.00		0.00	0.00	0.00

Crop Election Choice						
ARC Individual	ARC County	Price Loss Coverage				
None	CORN, SOYBN	None				

DCP Crop Data							
Crop Name	Base Acres CCC-505 CRP Reduction Acres PLC Yield			НІР			
Corn	121.60	0.00	124				
Soybeans	111.50	0.00	43				

TOTAL 233.10 0.00

NOTES

Tract Number : 4173

Description : E 19-102-54exc 16.4Ac. FSA Physical Location : SOUTH DAKOTA/MCCOOK ANSI Physical Location : SOUTH DAKOTA/MCCOOK

BIA Unit Range Number :

HEL Status : NHEL: No agricultural commodity planted on undetermined fields

Wetland Status : Tract contains a wetland or farmed wetland

WL Violations None

Owners MARY THEEL WEBER REVOCABLE TRUST

Other Producers

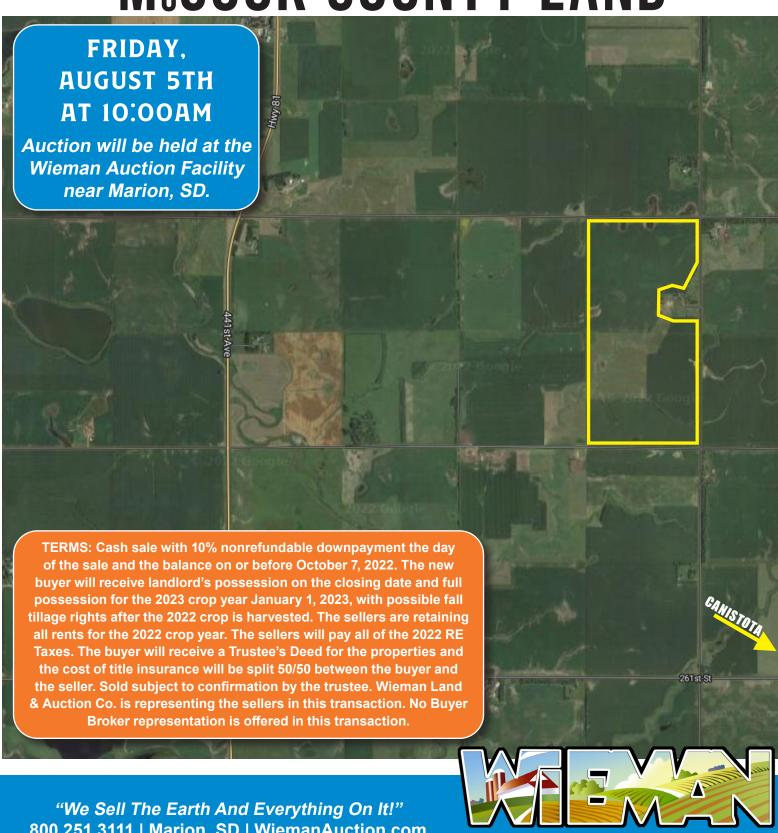
Recon ID : None

Tract Land Data							
Farm Land	Cropland	DCP Cropland	WBP	WRP	CRP	GRP	Sugarcane
295.02	234.48	234.48	0.00	0.00	0.00	0.00	0.00
State Conservation	Other Conservation	Effective DCP Cropland	Double Cropped	MPL	EWP	DCP Ag. Rel Activity	Broken From Native Sod
0.00	0.00	234.48	0.00	0.00	0.00	0.00	0.00

DCP Crop Data							
Crop Name	Base Acres	CCC-505 CRP Reduction Acres	PLC Yield				
Corn	121.60	0.00	124				
Soybeans	111.50	0.00	43				

TOTAL 233.10 0.00

303.64 ACRES McCOOK COUNTY LAND



800.251.3111 | Marion, SD | WiemanAuction.com Wieman Land & Auction Inc., 44628 SD HWY 44, Marion SD 57043